Vol. 2 Issue 2, Feb.2012, pp.263-272

# A Study of Ground Water Potential for Sustainable Development in Igbo-Ora, Oyo State, Nigeria

#### Kofo A Aderogba

Tai Solarin University of Education Ijebu Ode, Nigeria

#### Toun A Afelumo

Sheffield Hallam University Sheffield, United Kingdom

ABSTRACT: The entire system of Opeki Dam serving the Igbo-Ora Community of Oyo State is spent. Rainfall, rivers, ponds and swamps are seasonal and grossly inadequate. Thus, the quest for alternative sources of supply. Electrical Resistivity method of Geophysical investigation was adopted using Rectified Resistivity Meter (RRM) Model. Readings were taken of the earth resistance by sending fairly large current  $I(\mu A)$  into the ground. Data were collected from three locations: Igbole, Saganun, and Isale-Oba. A typical geo-electric section showing the thickness, depth, and lithography reveals that topmost is sandy clay soil (1m), followed by wet clay soil (2.1-3.1m); and at a depth of about 8.7m is the unsaturated weathered basement rock which is about 5.6m thick. Saturated weathered basement rock is about 11.3m thick and it is 20.0m deep on the average. The average resistivity within the first 1m is 120.3 $\Omega$ m and it is 156.1 $\Omega$ m to a depth of 20.0m. The groundwater potential may be feasible at the sounded points with average groundwater yield: An overburden unit depth of about 25m (on the average and total drill depth of between 35 and 38m). For sustainable water, the hole must be properly cased to a stable earth unit below the overburden unit.

#### BACKGROUND TO THE STUDY:

Access to safe drinking water is indicated by the number of people using proper sanitary sources, (Wikipedia, 2008). These improved drinking water sources include household connection, public standing pipe, borehole condition, protected dug wells, protected springs, and rain water collection, (Aderogba, 1999 and 2005 and Wikipedia, 2008). Sources that do not encourage improved drinking water include: unprotected well, unprotected springs, rivers or pounds, vendor- provided water, bottled water (consequential of limitations in quantity and quality of water), and tanker truck water. Access to sanitary water comes hand in hand with access to improved sanitation facilities for excreta. These facilities include connection to public sewer, connection to septic system, pour-flush latrine, and ventilated improved pit latrine. Unimproved sanitation facilities are: public or shared latrine, open pit latrine, or bucket latrine (Wikipedia, 2008). According to this source, the earth's surface consists of 70% water; and that water is available nearly everywhere if proper methods are used to get it. It went further to say that 'as a country's economy becomes stronger (as its GNP per capital or PPP rises) a larger percentage of its people tend to have access to drinking water and sanitation. Access to drinking water is measured by the number of people who have a reasonable means of getting an adequate amount of water that is safe for drinking, washing, and essential household activities.

As of the year 2006 (and pre-existing for at least three decades) there is a substantial short fall in availability of potable water in less developed countries, primarily arising from industrial contamination and pollution, (Aderogba, 2005 and In Print and Wikipedia, 2008). As of the year 2000, 20% of the populations of lesser developed countries did not have access to safe drinking water (World Health Organization, 2005 and Wikipedia, 2008). Implications for disease propagation are significant. Many nations have water quality regulations for water sold as drinking water, although these are often not strictly enforced outside of the developed world. The World Health Organization sets international standard for drinking water. A broad classification of drinking water safety worldwide can be found in Safe Drinking Water for International Travelers. It reflects the health of a country's people and the country's capacity to collect, clean, and distribute water to consumers. According to the United Nations' World Health Organization (2005), more than one billion people in low and middle - income countries lack access to safe water for drinking, personal hygiene and domestic use. These numbers represent more than 20% of the World's people. In addition, close to 3 billion people did not have access to adequate facilities for sanitation. Certainly, Nigeria is

#### Vol. 2 Issue 2, Feb.2012, pp.263-272

absolutely within this cohort and undoubtedly the almost 100,000 people living in Igbo-Ora and its immediate environment falls into this proportion.

In Igbo-Ora, the needs for water were met over time, mostly from streams, rivers, rain water harvesting, dew and of late, water hawks around by <u>mai-ruwa</u> and or Water Tanker Drivers, (Aderogba In Print). There is Opeki Dam commissioned for use for four of the seven major towns of the then Ibarapa Local Government Area namely Igbo-Ora, Eruwa, Lanlate and Idere. That was over four decades ago. There has not been reliable supply from the source any longer. The dam and its facilities and equipment are spent – it is now an "abandoned government property". Thus, nobody from the community thought of it as any source of supply any more. Whereas, the number, size and needs of the community kept on increasing in quantity and quality. In addition, the streams, ponds, and rivers (apart from drying-up) and rain sources are no longer sufficient nor meet the required specifications. The need for potable water for use industrially, commercially, domestically and even in agriculture, recreation and tourism etc are fast increasing over time, and space. Though Makinde (2002), Okwueze et al (1995), Edet et al (2002), Emenike (2001), Evans et al (2007), and Akpabi et al (2007) worked in different geological zones of Nigeria and with successes. But to the indigenes of Igbo Ora and the entire inhabitants, to bore holes for groundwater is expensive; and reliably uncertain source of water, (Aderogba, 1999, 2005 and In Print). These thus explain the need to explore alternative sources of water for sustainable development or to dispel and or confirm the certainty of groundwater for sustainable development in Igbo-Ora.

Therefore, the objective of this work is to ascertain the availability of groundwater and its physical conditions for development in Igbo-Ora. This is necessary because, for now, there must be alternative(s) to Opeki Dam and other sources of water for sustainable development in the community. It will find out the suitability of boreholes, at what levels and locations it may be suitable to store groundwater in quantity and quality for exploitation as a major source of water to the community and for sustainable development.

#### THE STUDY AREA:

The history of Igbo-Ora dates back to the early 18th Century when Lagaye, Lasogba, Olupeti, Ogboja, Baba-Aso, and Ajade came from different parts of 'the world' to settle as farmers and hunters where their descendants have finally settled today as distinct Quarters of Igbo-Ora. The amalgamations of the different quarters come to be what is called Igbo-Ora today. She was a nodal town that served as market centre for agricultural produce from the adjoining villages and farmsteads around. She was also a major trade route particularly for cattle between the extreme south and northern Nigeria. She was once the administrative Headquarters of Ibarapa Local Government Area (that was made up of Lanlate, Eruwa, Igbo-Ora, Idere, Aiyete, Tapa and Igangan). Today, she is the administrative Headquarters of Ibarapa Central Local Government Area of Oyo State that was carved out of the formal. The population is well over 100,000 (an estimate) people mainly agrarian, local craft men and women and civil servants - local government workers, teachers and lectures predominantly.

She can be located within the coordinates: 7®43'4" and 5®42'32;" and on an altitude of about 130m (450ft) above sea level. It is bounded in the North and West by Ibarapa North and East respectively and in the West and South by Ogun State. She falls within the populous SW Nigeria with the two geological Terrains: the basement complex (massive crystalline rock terrain) and the sedimentary unit (soft rock dominant). But locally, it is typically metamorphic which is underlain with granitic/quartzite suite, (Kogbe, 1986). It is suspected that the rock dominating this study area may be a good aquifer if fracturally weathered. Therefore, it may be a good water reservoir, (Trinity Composite Geoservices, 2008).

The topography is undulating, and the town is traversed by Agogo stream. There are a number of pounds and swamps from where the inhabitants draw water at their seasons - they all have water mainly during rainy seasons; and the swamps produce little spring water in the dry seasons, (Aderogba, In Print).

The climate is tropical continental: rainfall (with double maxima) is about 1600 mm on the average; and the temperature is usually about 27®c on the average too. Relative Humidity is high. It is not less than 80% on the average. The vegetation is purely Guinea Savanna with tall grasses and stuntedly grown trees of thick barks. Typically, there are tall trees and palms in swamp areas and along river banks. But grass burning and felling of trees, clearing of forest for cultivation of crops and lumbering have changed the natural vegetation to cultigens and secondary forests and grassland. There is a University Campus, a comprehensive Hospital, Several Secondary Grammar and Comprehensive Schools and Colleges, that is, talk less of numerous Nursery and Primary Schools.

#### Vol. 2 Issue 2, Feb.2012, pp.263-272

Apart from the physical presence of State and Federal Governments, Igbo-Ora has long been the Administrative Headquarters of Local Government Council. There are five major markets that are observed at five days interval, that is, apart from Area Commercial Centers, lock-up shops and supermarkets that are found scattered all over along the streets and major roads of the town. Apart from the agricultural produce- maize, yam, cassava, vegetable, melon etc, - manufactured items are brought in from the neighboring urbanized centers - Lagos, Ibadan and Abeokuta – for sale.

But non-existence of adequate supply of potable water has made the inhabitants to seek for alternatives for sustainable development, (Aderogba, In Print). Among the alternatives is the borehole source which is perceived to be very expensive to dig and equipped compared to the financial capability of the agrarian community. That explains the weariness of the members of the community to attempt the uncertain venture of digging boreholes. Also, there is non-challant attitude of the governments in power to wade into the problem thus, the objective of the work.

#### METHODOLOGY AND DATA COLLECTION:

Electrical Resistivity Method of geophysical investigation was adopted for the study that is, using Rectified Resistivity Meter (RRM) Model otherwise known as Terra Meter of High Precision and Accuracy. It involves measurement of the earth resistance by sending a fairly large current I(mA) into the ground and recording the response as potential difference  $\Delta V(mV)$ . The currents were sent into the ground at ten points each at predetermined locations at Igbole, Saganun and Oke-Odo. Two of the locations (Igbole and Oke Ode) are privately owned and sponsored while the third belongs to Oyo State Government. But the three locations were examined within the second week of the month of March, 2008. The eventual plotted resistivity values were obtained using the working relations, as specified by Wenner Array: In the concept, electrode arrangements are used in resistivity survey. It consists of four equally spaced collinear electrodes with the outer two serving as current sources and the inner as potential measuring points, (Sheriff, and 1991):

$$K = 2\pi a$$

where K = constant

a = inter-electrode spacing.

Similarly, Schlumberger Configuration electrode arrangements are used in surface resistivity survey. It consists of four collinear electrodes with the outer two serving as current sources and the inner two (which are closely spaced about the midpoint of the outer points) are serving as potential measuring point; and see Table IV and Fig. IV below. This can be expressed as:

$$K = \frac{2\pi (L^2-l^2)}{2l}$$

Again, where K = Geo-electric constant.

$$\rho a = K.R$$

= apparent resistivity

L = Distance between 1st and last electrodes (Two outer electrodes).

1 = Distance between 2nd and 3rd electrodes (Two inner electrodes).

Table I: Resistance and Resistivity Readings at Igbole.

Station Number	Resistance	Resistivity	
1	1.810	170.6106	
2	1.528	144.0292	
3	1.455	137.1483	
4	1.119	105.4769	
5	1.2	111.112	

Vol. 2 Issue 2, Feb.2012, pp.263-272

6	1.219	114.9029
7	1.15	108.399
8	0.962	90.67812
9	1.094	103.1204
10	1.019	96.05094

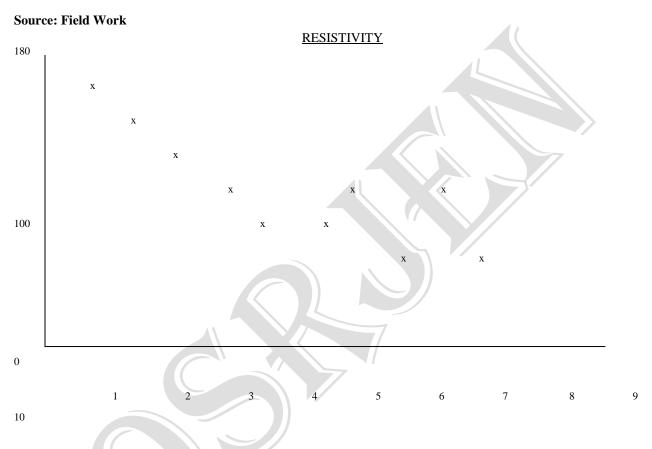


Fig. 1: Profile at Igbole. (a = 12m 1 = 3m)

Table II: Resistance and Resistivity Reading at Saganun.

Station No.	Resistance	Resistivity
1	1.86	171.8110
2	1.552	146.1112
3	1.123	124.1121
4	1.116	106.0845
5	1.6	113.105
6	0.898	89.8821
7	1.221	115.0121
8	1.126	113.103
9	1.096	115.0101

Vol. 2 Issue 2, Feb.2012, pp.263-272

1 011 2 155 de 2,1 e512012, pp. 200 2.12			
10	1.018	95.10102	П
10	1.010	75.10102	

#### Source: Field Work

#### **RESISTIVITY**




Fig. 2: Profile at Saganun (a = 12m 1 = 3m)

Table III: Resistance and Resistivity Readings at Oke-Odo.

Station Number	Resistance	Resistivity
	1.78	162.6101
2	1.422	138.1210
3	0.891	88.7781
4	1.011	101.2887
5	1.2	110.013
6	0.92	114.2014
7	1.15	101.158
8	1.331	128.1282
9	1.090	98.01202
10	1.004	94.60502

Source: Field Work






Fig. 2: Profile at Oke Odo (a = 12m l = 3m)

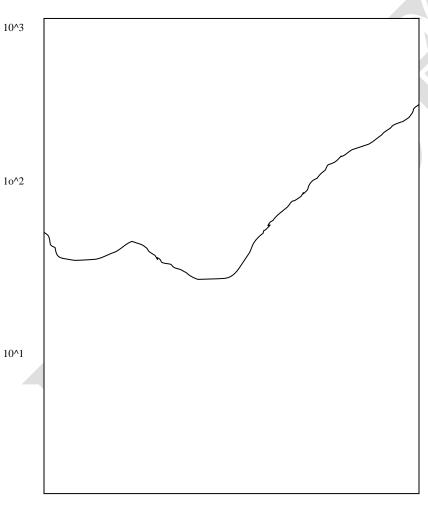
TableIV: Typical Schlumber's Configuration for Igbo-Ora.

No.	Distance	Resistivity 1	
1.00	119.3300 2		1.50
114.7900			
3	2.00	85.4600	
4	2,50	73.6400	
5	3.00	74.5300	
6	4.00	72.5600	
7	5.00	77.7700	
8	6.00	78.0100	
9	8.00	81.2500	
10	10.00	80.5600	
11	12.00	74.6300	
12	15.00	71.2900	

#### Vol. 2 Issue 2, Feb.2012, pp.263-272

18	45.00	86.3100
17	40.00	67.3300
16	35.00	60.1400
15	30.00	58.9100
14	25.00	56.4300
13	20.00	72.2300

Source: Field Work



No.	Res. Tl	nick. Dep	th	
		77		
1	120.3	1.0	1.0	
2	52.2	2.1	3.1	
3	115.1	5.6	8.7	
4	30.2	11.3	20.0	
5	156.1			
V	Weighted RN	MS: 0.1		

Current Electrode Distance (AB/2) [m]

10^2

10^1

10^0 10^0

10^3

#### Vol. 2 Issue 2, Feb.2012, pp.263-272

Fig. 4: Typical Schlumberger Configuration For Igbo-Ora

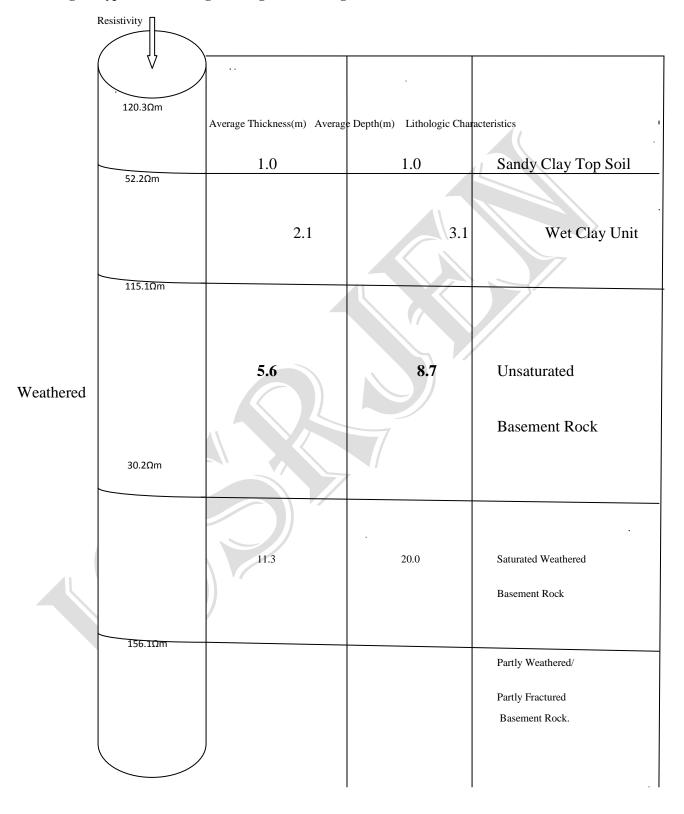


Fig.5: Typical Geo-electric Section at the Sounding Positions at Igbo-Ora.

#### Vol. 2 Issue 2, Feb.2012, pp.263-272

To suitably locate the best point for borehole, the ten stations of each location were examined using profiling. The least resistive points were sounded for better vertical resolution. The sounding data were processed with manual curve matching. This involves use of auxiliary and master curves. The obtained parameters were fed into the computer using resist programme for iteration to enhance better sub-surface resolution for geo-electric configuration (Trinity Composite Geosciences Services, 2008).

#### **RESULTS AND INTERPRETATION:**

The sounded points are 8, 6 and 3 at Igbole, Saganun and Oke Odo respectively. See Tables I, II, III and IV and Figures 1, 2, 3and 4. The resistance and resistivity readings are 0.962 and 90.67812, 0.898 and 89.8821, and 0.891 and 88.7781 respectively on Tables I, II and III. All over, there are five layers of rocks: the topmost layer is the **sandy clay top soil** with average resistivity value of  $120.3\Omega$ mn and to the depth of about 1.00m and thickness of 1.00m too. See Fig. 5 above. The top soil is underlained by **wet clay unit** with average resistivity value of  $52.2\Omega$ m and to the depth of about 3.1m on the average. Also, it is 2.1m thick averagely. Immediately beneath is the **unsaturated weathered basement rock** with resistivity value of  $115.1\Omega$ m, thickness of 5.6m and depth of 8.7m. The fourth layer is the **saturated weathered basement rock**. The average resistivity, thickness and depth of the layers are  $30.2\Omega$ m 11.3m and 20.0m respectively. The average thickness is 11.3m. The last layer is fairly deep. This work cannot determine the depth and thickness, but it is **partly weathered and partly fractured basement rock** with resistivity value of about  $156.1\Omega$ m on the average. See Fig. 5 above.

#### DISCUSSIONS AND CONCLUSION:

The type of rock in Igbo-Ora is predominantly massive granitic gneisses quartzitic rock and mixed migmatised to unmigmatised gneisses suites. It is typically metamorphic environment which is underlain with granitic/quartzite suite. The curve type encountered is the HKH-curve which is a good indication of suitability for ground water exploration and exploitation. The obtained sounding parameters suitably establish the overburden depth of 25m and feasible total drills of 35 - 38m that characterize the sounded points.

The rock dominating the area may be good aquifer as it is fracturally weathered and thus a good ground water reservoir. The results dispel the fear that any expenditure on borehole will be futile and unproductive effort. The three locations, Igbole, Saganun and Oke Odo have good potential for ground water supply that will worth the investment in boreholes and that will sustain development in the community. At Oke Odo, the aquifer has more potential to withstand high rate of discharge than the others. It is relatively thicker. In addition, the work has revealed the lithologic composition of the study area for purpose of engineering constructions and installations. Also, the aquifers and their depth of burial are now known.

The hole must be properly cased; and to a stable earth unit below the overburden unit to ensure longevity, quantity and quality production. Also in these regards, appropriate gravel packing and grouting will need to be applied in each case for better performance.

Beyond reasonable doubt, this study has allayed the fear that Igbo – Ora does not have enough groundwater that may worth expending the amount of money for bore holes in the region. It is now a guide to all stake holders in the ground water resources management and at the locations in particular to explore and exploit ground water for sustainable development.

In conclusion, since there are no reliable potable water sources that can sustain development in Igbo- Ora, and there is this alternative from the aquifer, the choice is now for the government and people of Igbo – Ora to choose between rehabilitating the Opeki Dam or build a new Dam or bore holes for the community. Igbo – Ora must develop: There is no community that can develop without reasonable quantity of portable water. Therefore, all tiers of government and Non-Governmental Agencies have to wade-in to provide the community with water through bore holes and or maintain the Opeki Dam. The prospects of Boreholes are high in quite a number of locations within the locality.

Vol. 2 Issue 2, Feb.2012, pp.263-272

#### REFERENCES

Aderogba, K. A. (1999) "Quality Potable Well Water for All in Urban Centers of Ogun State, Nigeria by the Year 2010 AD" <u>Arts and Social Sciences Forum Journal.</u> Vol. 1 No 1 pp. 1-11.

Aderogba, K. A. (2005) "Ground Water Development in Nigeria: A case Study of Abeokuta- Ewekoro-Ifo-Ota-Agbara Axis of Ogun State, Nigeria." <u>International Journal of Environmental Issues</u>, Vol. 3 No.1 (June) pp.51-68.

Akpabio, I. O. and Udoinyang, I. E (2007) ' Electrical Resistivity Survey for Groundwater Exploration in Orumba South of Anambra State. ' Journal of Scientific and Industrial Studies. No.5. pp. 92-96.

Edet, A. E and Okereke, C. S. (2002) "Delineation of shallow Groundwater Aquifers in the Coastal

Plain Sands of Calabar Using Surface Resistivity and Hydrological Data." <u>Journal of African Earth Sciences.</u> Vol. 35. pp. 433-443.

Emenike, J. A (2001) "Geophysical Exploration for Groundwater in a Sedimentary Environment: A Case Study of Nanka Formation in Anambra Basin." <u>Global Journal of Pure and Applied Sciences</u>. No 7 pp. 1-5.

Evans, U. F and George, N. J. (2007) "Resistivity Study of the Groundwater Potential at Aka-Offot and Ikot Ntuen Nsit Villages in Uyo Capital City Development Area of Akwa Ibom State, Nigeria." <u>Journal of Environmental Studies.</u> Vol. 3 No. 4 pp. 114-118.

Kogbe, C. A. (1986) Geology of Nigeria. Jos: Rock View Nigeria Ltd.

Makinde, V. (2002) "Determination of Borehole Site for Extensive Agriculture Irrigation Works." Paper presented at the 27th Annual Conference of Nigerian Institute of Physics, Sheraton Hotel and Towers, Abuja. (18th-21st September).

Okwueze, E. E.; Selemo, A. and Ezeanyim, V. I. (1995) "Preliminary Lithologic Deductions From a Regional Electrical Resistivity Survey of Ogoja, Nigeria." <u>Nigeria Journal of Physics</u>, No.7 pp. 15-17.

Palmer. D (1980) The Generalised Reciprocal Method of Seismic Refraction Interpretation. Society Exploration Geophysics.

Sheriff, R. E (1991) Encyclopedia Dictionary of Exploration Geophysics. (Third Edition)

Tulsa: Society of Exploration Geophysicists pp.260 and 330.

Spies, B. R (1989) Depth of Investigation of Electromagnetic Sounding Method. Geophysics. No.54, pp.872-888.

Trinity Composite Geoservices (2008) "Geophysical Site Investigation for Sitting a Viable Point for Groundwater Exploitation at Igbole Area, Igbo-Ora, Oyo State." Ibadan: Trinity Composite Geoservices.

Wikipedia (2008) Drinking Water-Wikipedia: The Free Encyclopedia. Coy.

World Health Organization (2005) Safe <u>Drinking Water for International Travelers</u>. Geneva: World Health Organization.